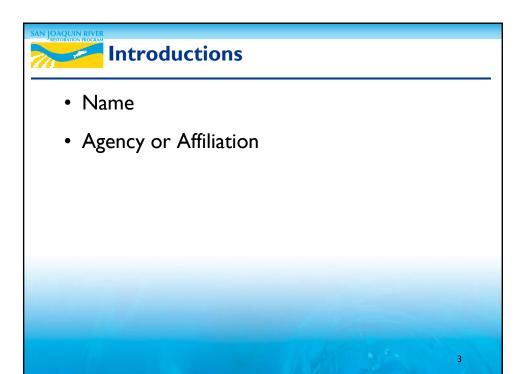
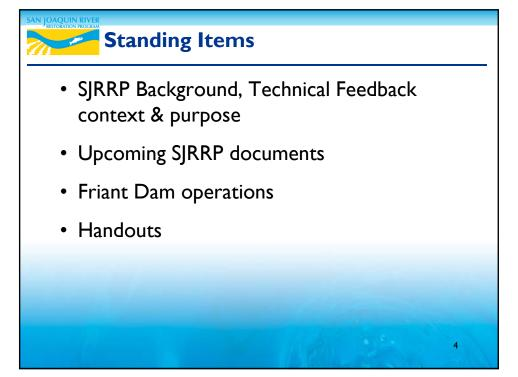




- Welcome and Introductions
- · Standing Items
- 2013 Monitoring and Analysis Plan (MAP)
 - MAP Introduction and Overview
 - RA Recommendations Overview
 - 2013 Studies
 - Seepage Management and Monitoring
 - · Levee Geotechnical Exploration
 - · Fisheries Studies
 - Sediment Studies
 - Conclusions/ next steps





Settlement Background	
1988	Lawsuit filed challenging Reclamation's renewal of the long-term contracts with Friant Division contractors
2004	Federal Judge rules Reclamation violated Section 5937 of the Fish and Game Code
2005	Settlement negotiations reinitiated to avoid remedy phase
2006	Settlement Agreement reached, implementation begins
2009	Federal legislation enacted
	5

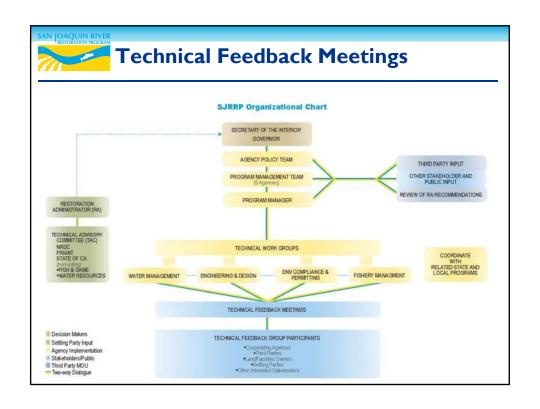


Settlement Goals

- Restoration Goal
 - To restore and maintain fish populations in "good condition" in the main stem of the San Joaquin River below Friant Dam to the confluence of the Merced River, including naturally reproducing and self-sustaining populations of salmon and other fish.
- Water Management Goal
 - To reduce or avoid adverse water supply impacts to all of the Friant Division long-term contractors that may result from the Interim Flows and Restoration Flows provided for in the Settlement.

6







 Exchange of restoration technical information between the Implementing Agencies, Cooperating Agencies, Settling Parties, Third Parties, landowners, and other interested stakeholders.

9



Upcoming SJRRP Documents

• Draft Monitoring and Analysis Plan

10

