

## Seepage and Conveyance Technical Feedback Group Meeting

August 20, 2014

Patti Ransdell

### INTRODUCTION



#### **Agenda**

- Introductions
- Restoration Flow Update
- SJRRP Updates
- Status of Seepage Projects
- Site Evaluation and Preliminary Designs
- SJR Levee Evaluations Update
- Wrap-up, Action Items

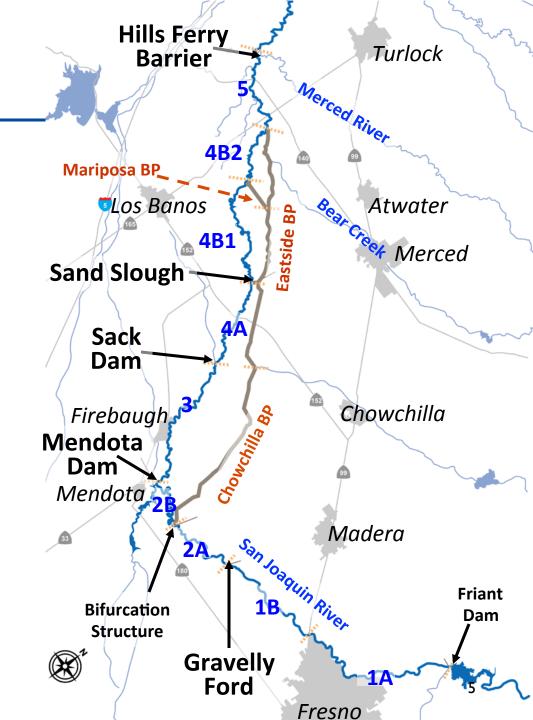


Katrina Harrison

# RESTORATION FLOW SCHEDULE



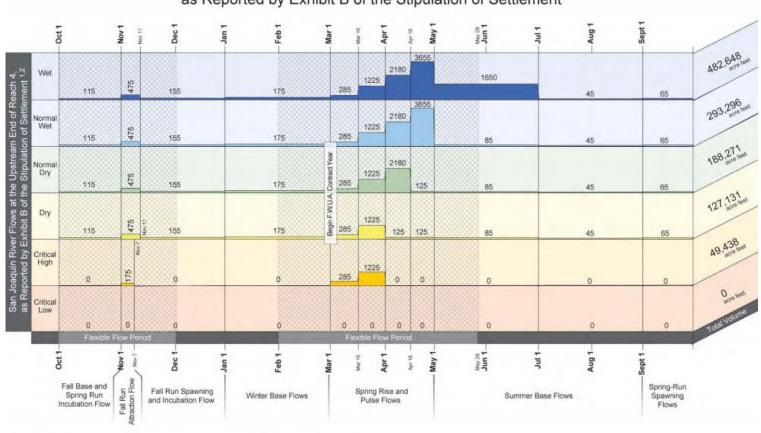
- SJRECWA Releases
  - To Mendota Pool
  - No flow below SackDam
- Critical Water Year
   Type
  - No water for SJRRP





#### **Hydrographs**

San Joaquin River Flows at the Upstream End of Reach 4, as Reported by Exhibit B of the Stipulation of Settlement<sup>1,2</sup>



<sup>1 -</sup> NRDC v Rodgers, Stipulation of Settlement, CIV NO. S-88-1658 - LKK/GGH, Exhibit B. September 13, 2006

<sup>2 -</sup> Hydrographs reflect assumptions about seepage losses and tributary inflows which are specified in the settlement

Katrina Harrison

### SJRRP UPDATES



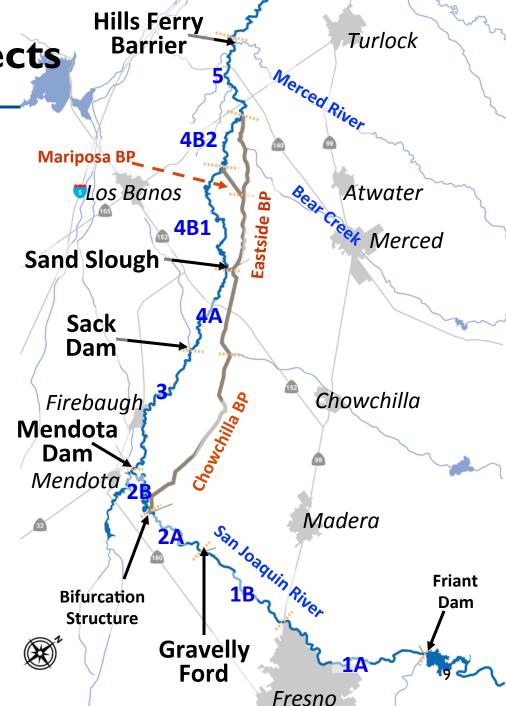
#### **Fisheries Actions**

- 54,000 spring-run Chinook salmon bred in the hatchery below Friant were released this spring
- Immature "jack" fish
- Spring-run are an endangered species
- I0j Rule protects landowners from ESA actions if conducting any lawful activity
- No fishing unlawful activity



#### Phase I Projects

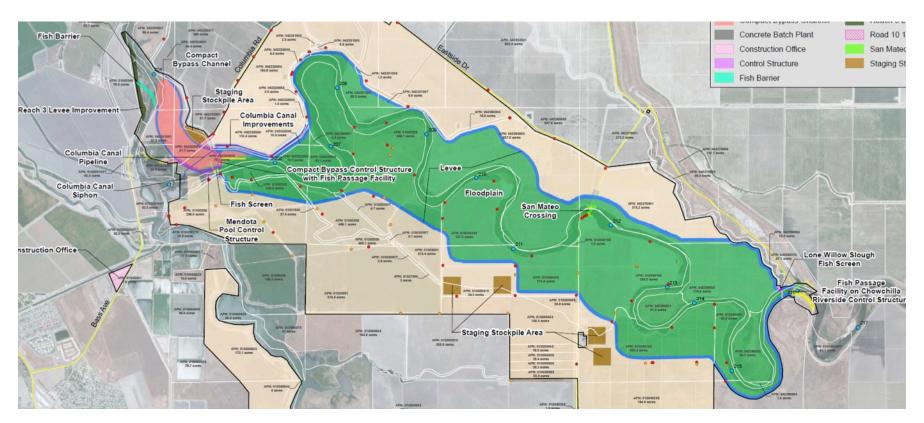
- Reach 2B
- Arroyo Canal / Sack
   Dam
- Reach 4B
- Mud and Salt
   Sloughs





#### Reach 2B

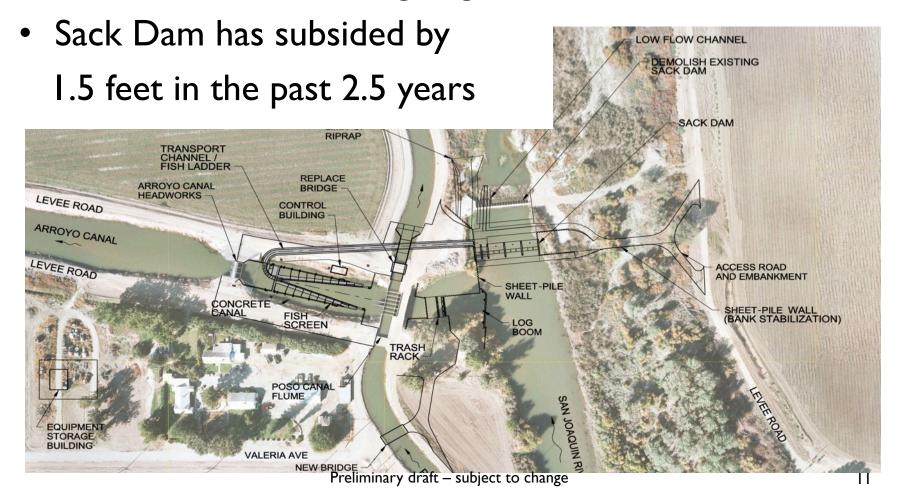
- Public Draft EIS/R March 2015
- Will contain a Preferred Alternative
- Construction in 2017





#### **Arroyo Canal / Sack Dam**

- Signed FONSI September 4, 2013
- Financial Assistance ongoing





#### Reach 4B

Environmental Compliance contract back on

- Public Draft
- Construction





#### **Mud and Salt Sloughs**

- On hold pending assessment of need scheduled for 2020 / 2021
- "Modifications to enable the deployment of seasonal barriers to prevent adult anadromous fish from entering false migration pathways in the area of Salt and Mud Sloughs."

Brian Heywood

### SEEPAGE PROJECT STATUS



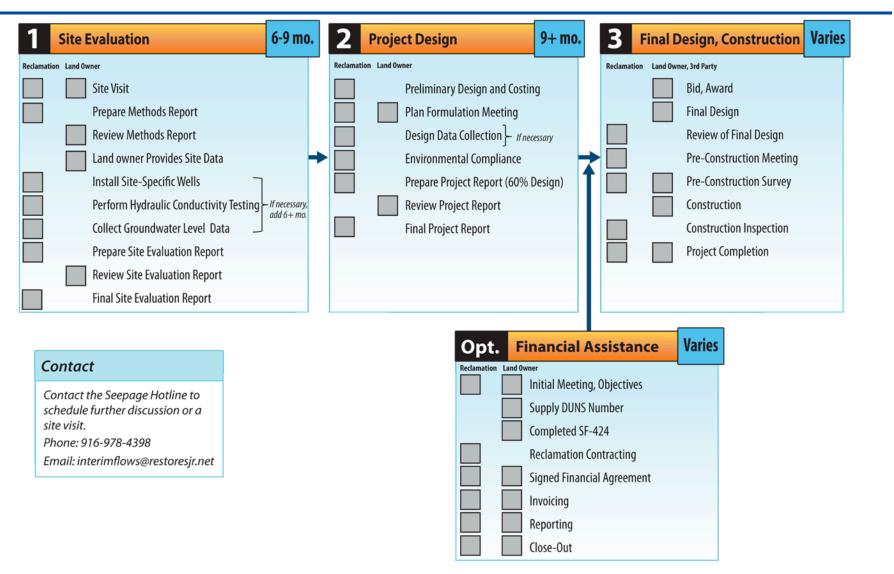
#### Seepage Project Approach

- Split potential areas of impact into seepage parcel groups
- Prioritize parcel groups based on most at-risk properties
- Initiate first tier of priority parcel groups

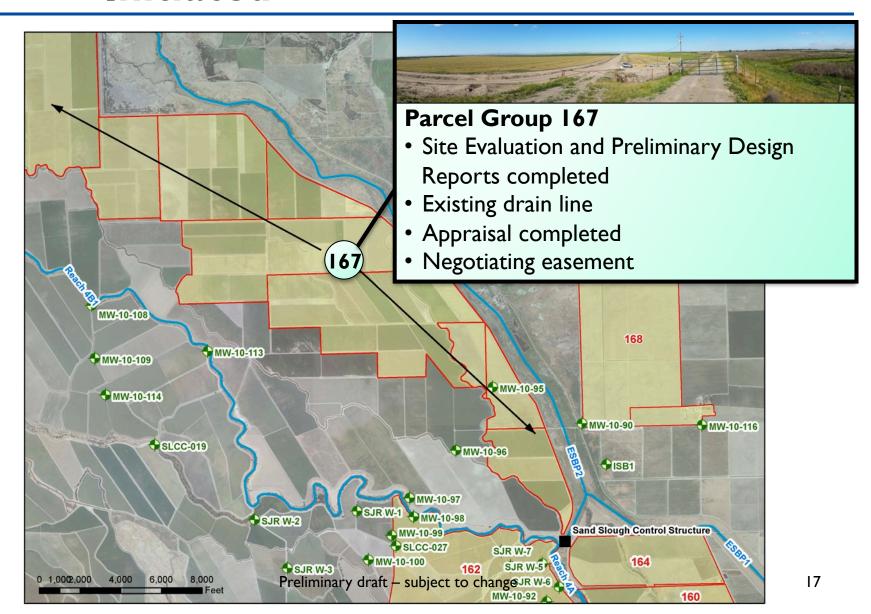
Flow	# Projects
300 cfs	3
700 cfs	I
1,300 cfs	6
2,000 cfs	11
4,500 cfs	70
Total	91



#### **Seepage Project Process**









#### **Monitoring for Site Evaluations**



- Groundwater monitoring wells
   Cropping patterns
- Soil salinity
- River flow/stage
- Aerial mapping
- Levee testing (DWR)
- Refuge operations

- Refuge operations

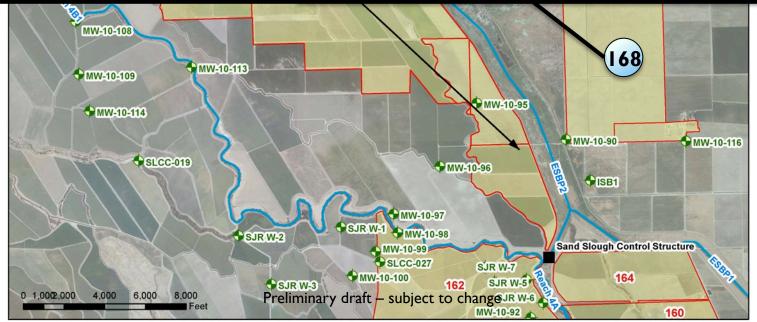






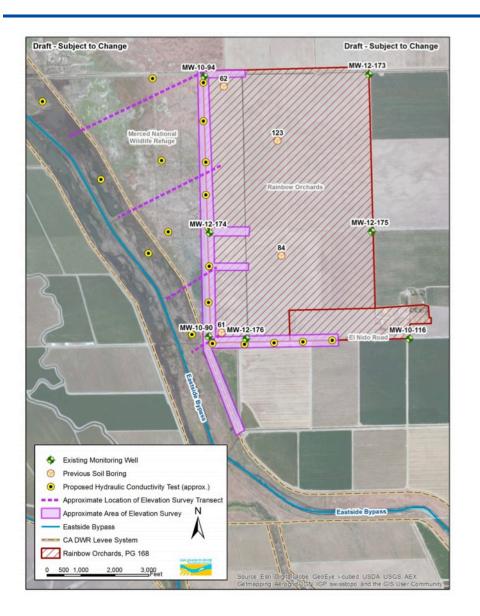
#### Parcel Group 168

- Site Evaluation and Preliminary Design Reports completed
- Appraisal Completed
- Working on 60% Design
- Hydraulic conductivity testing





### Hydraulic Conductivity Testing



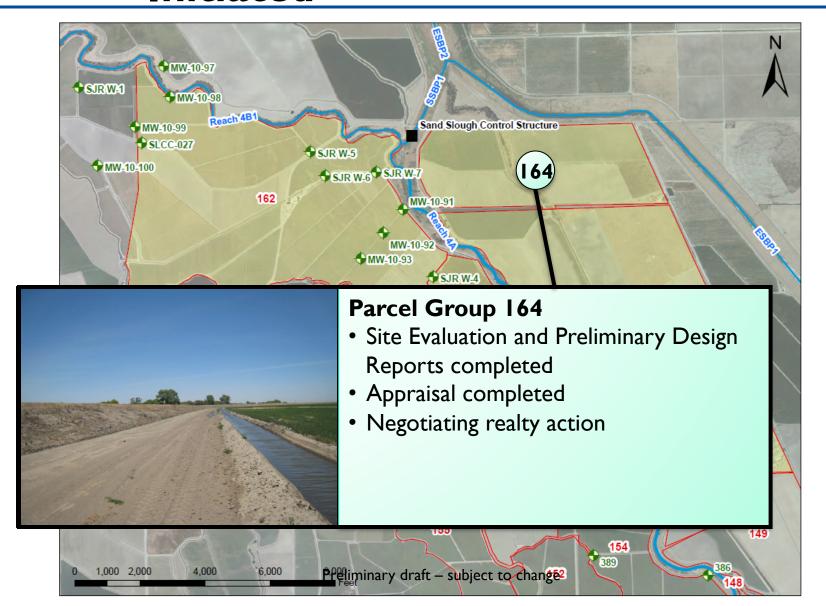
- 47 Hand augered holes
  - Multiple holes per site
    - Testing, Classification
  - 6 to 17.5 ft bgs
- Hyd. Conductivity Testing
  - 18 "pump-out" tests
  - 15 "pump-in tests



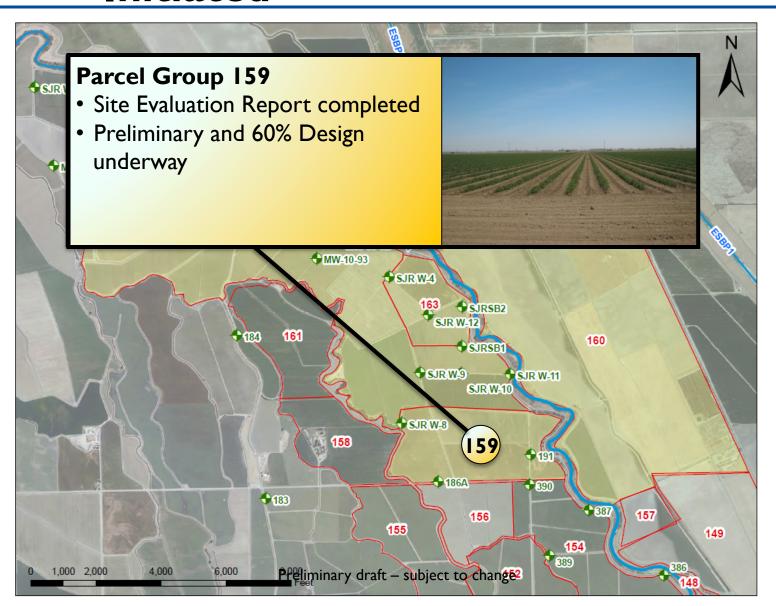
### **Hydraulic Conductivity Testing**



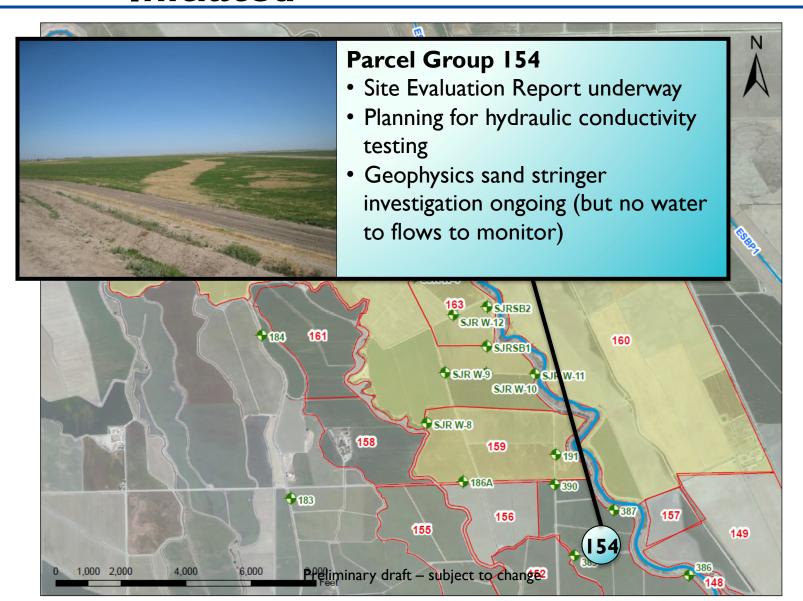




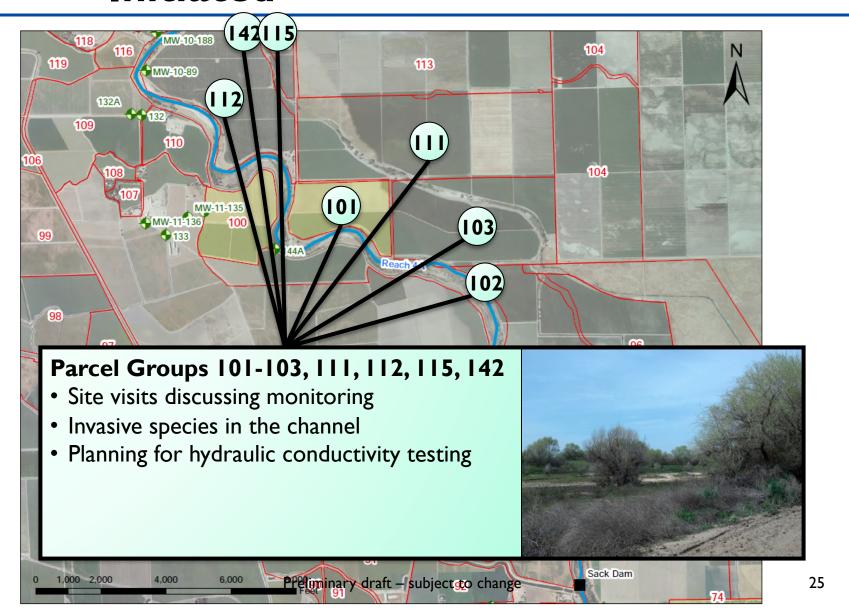




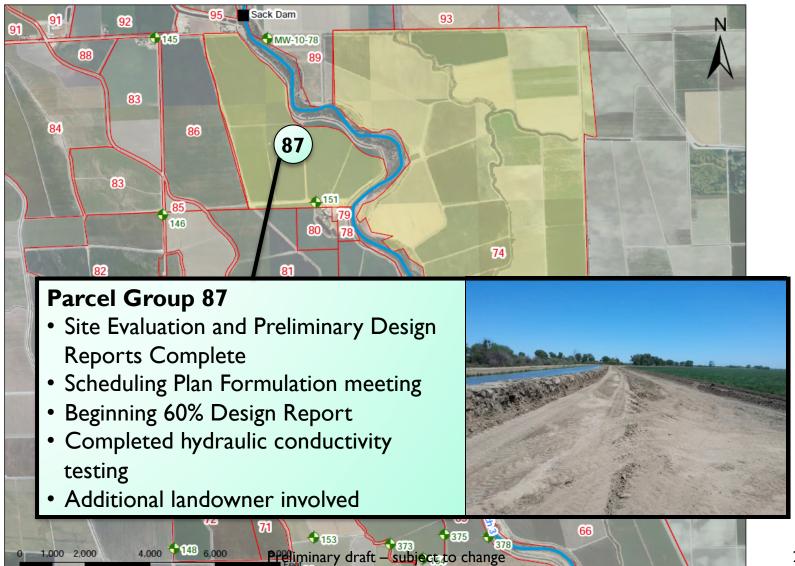




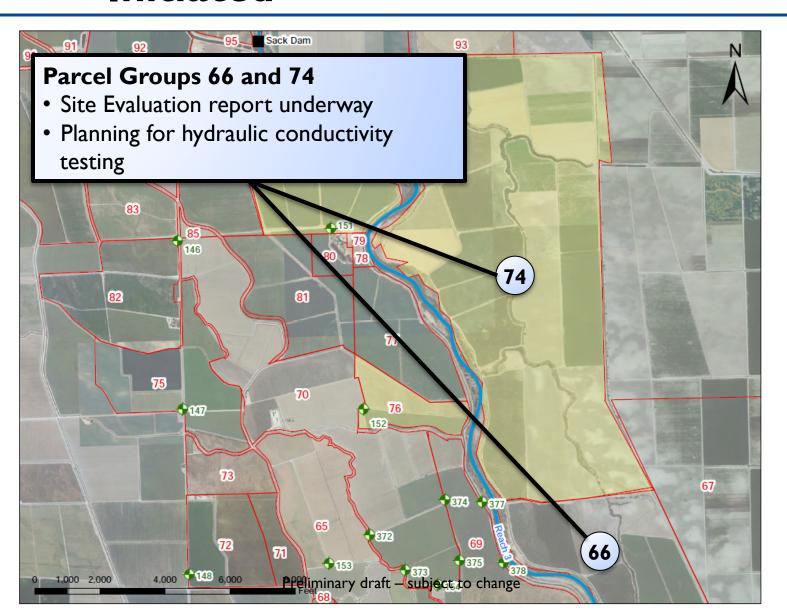




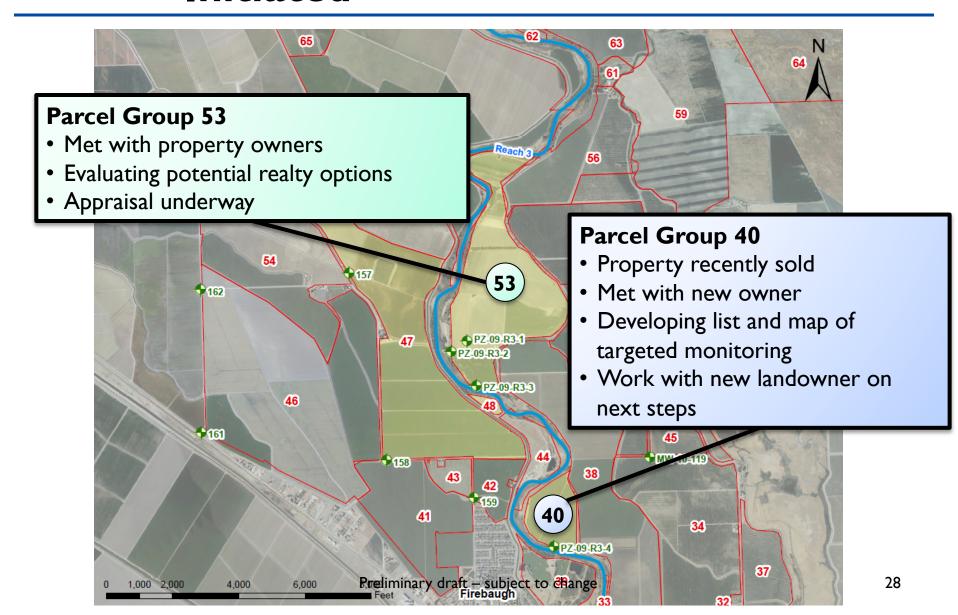








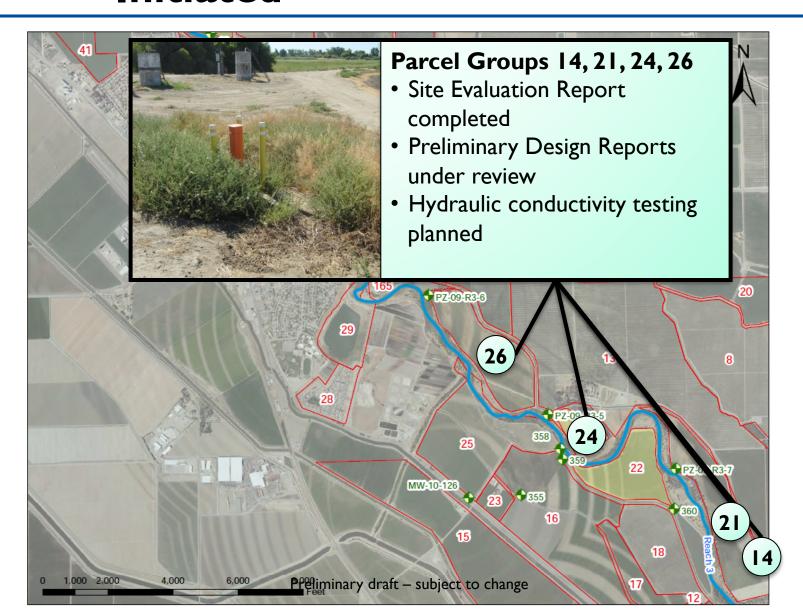














### **Seepage Projects Summary**

Flow	# Sites*	Site Visits Performed	Site Evaluations Begun / Completed	Preliminary Designs Begun / Completed	60 % Designs
>300 cfs	3	3	3 / 3	3 / 3	1/0
300 - 700 cfs	2	2	2/2	2/0	
700 - 1,300 cfs	6	5	2 / I	2/2	1/0
1,300 - 2,000 cfs	П	5	1/1	1/1	
2,000 - 4,500 cfs	70	2	0 / 0	0/0	
Total	92	17	8 / 7	8 / 6	

<sup>\*</sup>Based on initial parcel prioritization.

	Sites Completed	Sites in Planning Stage
Hyd. Cond. Testing for 60% Design	2	4

Eric Abrahamsen

### SITE EVALUATIONS



#### **Site Evaluations**

#### Purpose

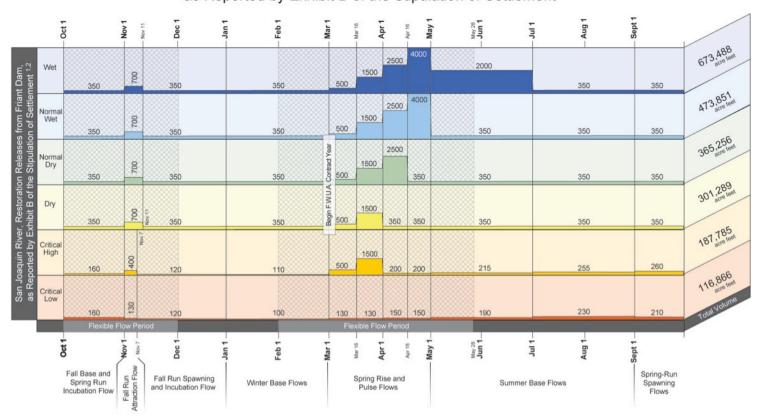
- Evaluate the property's susceptibility to seepage damage from Restoration flows in the SJR/ Bypasses
- Provide direction on preferred seepage mitigation designs



#### **Level of Protection**

#### SJRRP Hydrograph

San Joaquin River, Restoration Releases from Friant Dam, as Reported by Exhibit B of the Stipulation of Settlement<sup>1,2</sup>



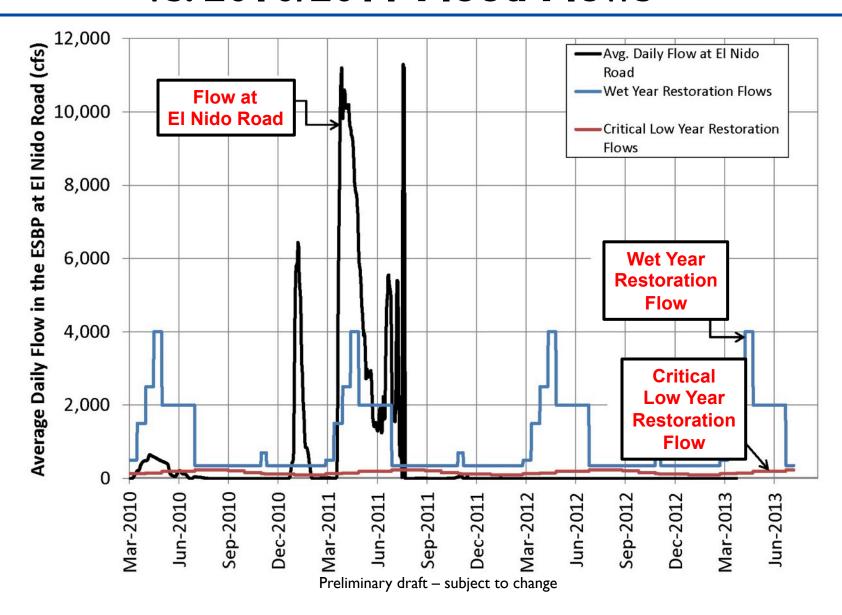


#### **Level of Protection**

- 4,500 cfs design flow
  - Based on 4,500 cfs design capacity from the Settlement
  - Water surface elevation from the SJRRP HEC-RAS Model,
  - Protection intended for Restoration Flows, not Flood Flows
- Pre-existing shallow groundwater
  - Addressed during Site Evaluation
  - SJRRP designs are not intended to improve existing conditions



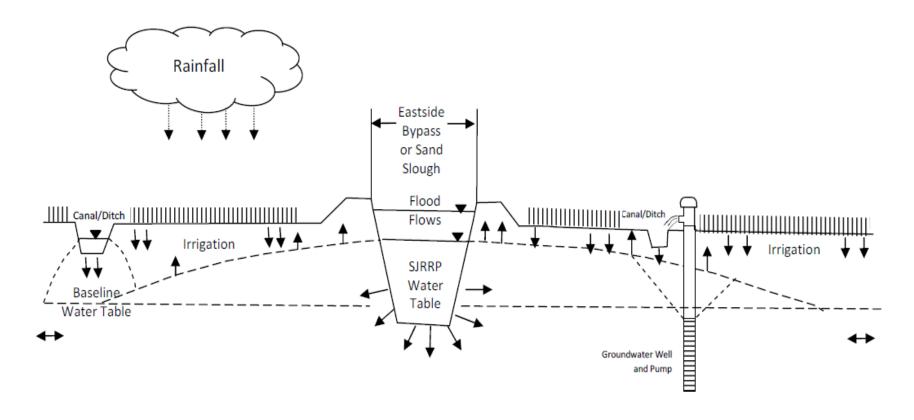
## Wet Year Restoration Hydrograph vs. 2010/2011 Flood Flows





## **Site Evaluation Data Evaluated**

#### Conceptual Model of Factors Influencing Groundwater Levels






#### Site Evaluations Data Evaluated

### Monitoring wells

- Construction
- Geologic logs
- Groundwater quality
- Groundwater levels
- Depth to barrier

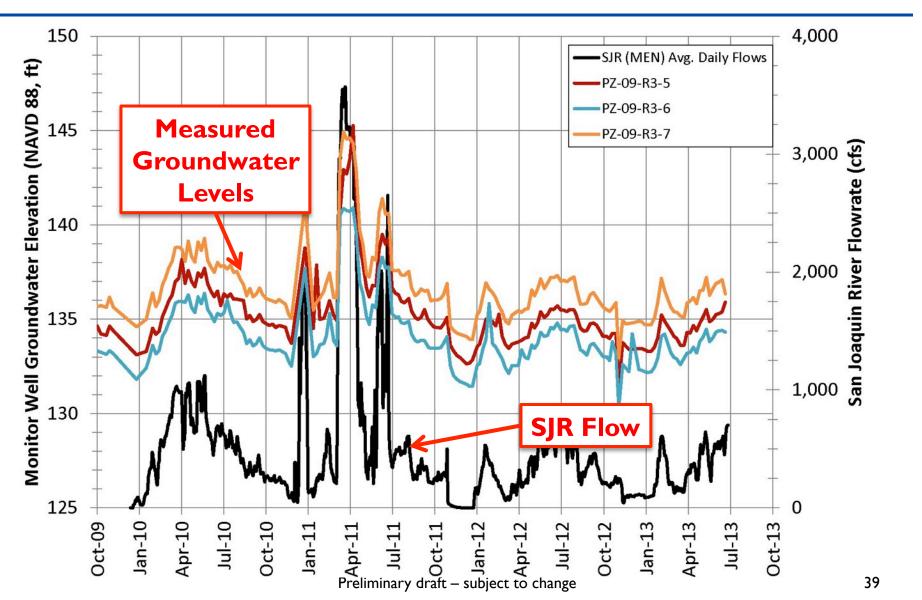
#### Soil borings

- Geologic logs
- Hydraulic conductivity
- Depth to barrier



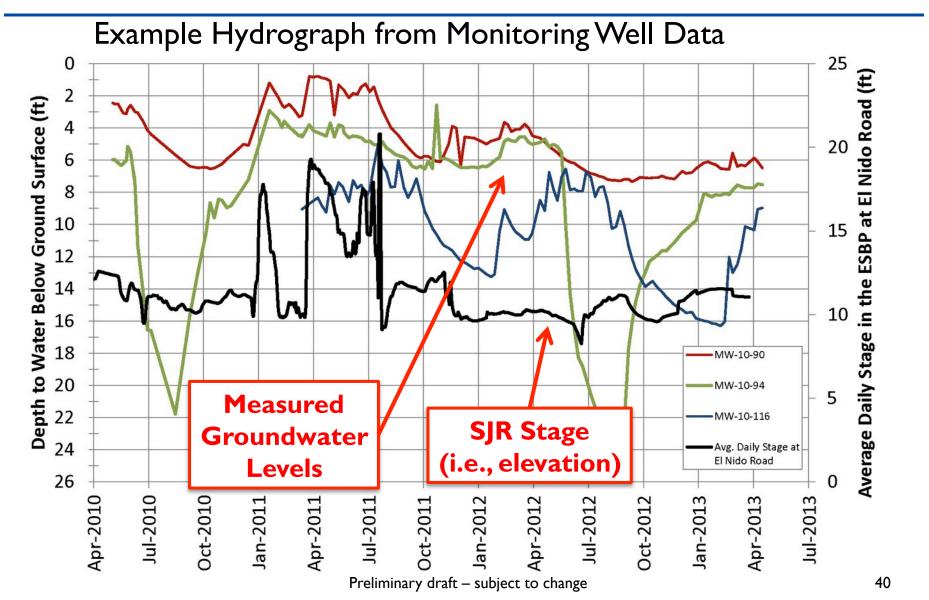


#### Site Evaluations Data Evaluated





#### Site Evaluations Data Evaluated





#### Site Evaluations Data Evaluated Cont.

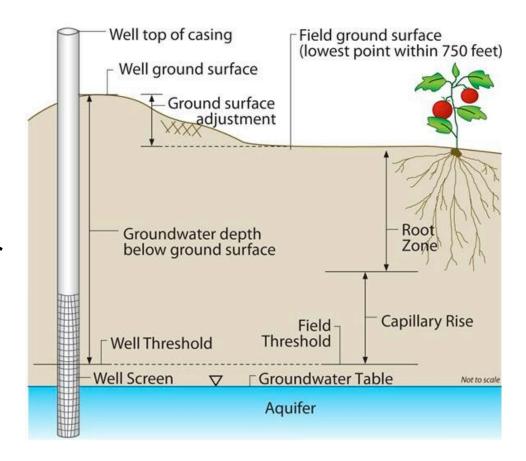
- Climate
- Irrigation practices
- Soils and salinity
- DWR (NULE) levee assessments
  - Geomorphic assessment
  - Geotechnical assessment
  - Cone penetration testing (CPT)
- Topography
  - LiDAR

- Subsidence
- Historic Observations
  - Past locations on the SJR (historic maps)
  - Past impacts due to flooding events (landowner reported, 2011 observations)
  - Paleo-channel mapping
  - Groundwater Model
- HEC-RAS hydraulic model
  - Determination of water surface elevations in relation to nearby ground



## Seepage Threshold

- Shallower of two methods
  - Agricultural method
    - Effective root zone
    - Capillary fringe
  - Historical groundwater method





#### **Data Evaluation**

- Does the data indicate a possible seepage impact influenced by SJRRP Restoration Flows?
- Which seepage projects are feasible based upon the data?
- Which alternatives will be effective in mitigating the impacts from SJRRP Restoration Flows?
- Develop initial screening of seepage project alternatives
- Present findings to the landowner

Mike Day

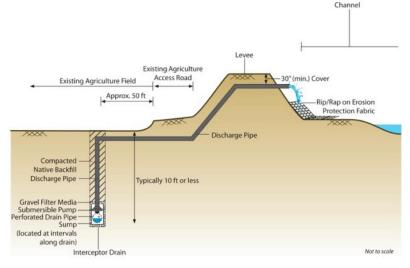
# PRELIMINARY DESIGNS AND ESTIMATES



## Seepage Project Alternatives

## Physical

- Slurry walls; sheet piles
- Seepage plug
- Drainage ditch
- Interceptor lines
- Shallow groundwater pumps
- Buildup of low lying areas
- Channel conveyance improvements
- Non-Physical
  - Seepage easements





## **Project Alternative Screening**

- Alternatives reviewed, but typically not selected
  - Sheet piles
    - Expensive compared to slurry walls
  - Seepage plug
    - Needs site dewatering, expensive
  - Buildup of low lying areas
    - Need proper borrow material, ag soil suitability, expensive
  - Shallow groundwater pumps
    - Expensive
  - Drainage Ditch
    - Levee safety criteria places ditch away from toe and into farmed field



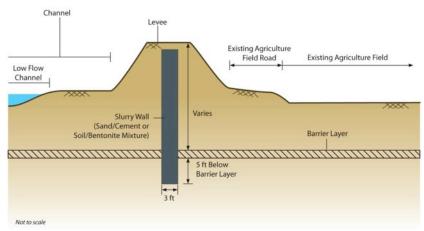
## **Project Alternative Screening**

- Alternatives typically not screened out
  - Slurry walls
  - Interceptor lines
  - Pumping of existing wells to supplement other options
  - Seepage easements



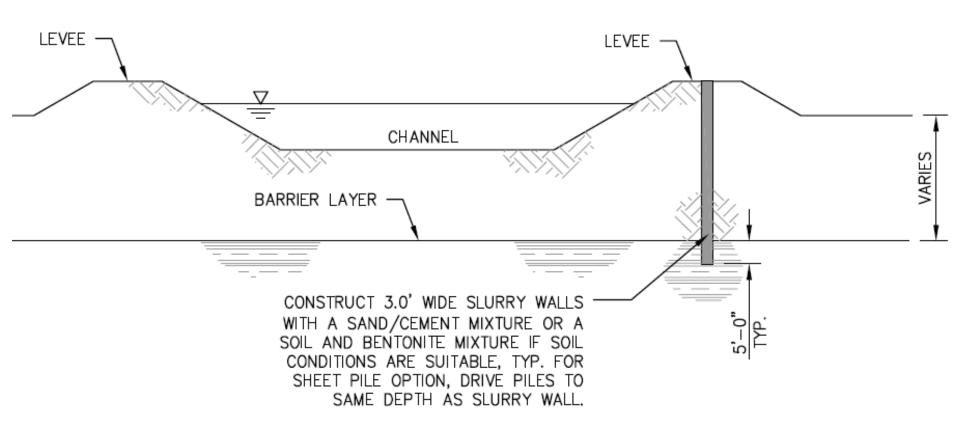
## Slurry Wall Preliminary Design

- Located in the center of the existing levee embankments
- Depth to barrier determined by utilizing geologic information from geologic logs
- Extend from the top surface of the embankment to depths 5 feet into the barrier
- 3 feet in width
- Soil-bentonite slurry, sand-cement could be used if needed/required





## Slurry Wall – Typical Detail



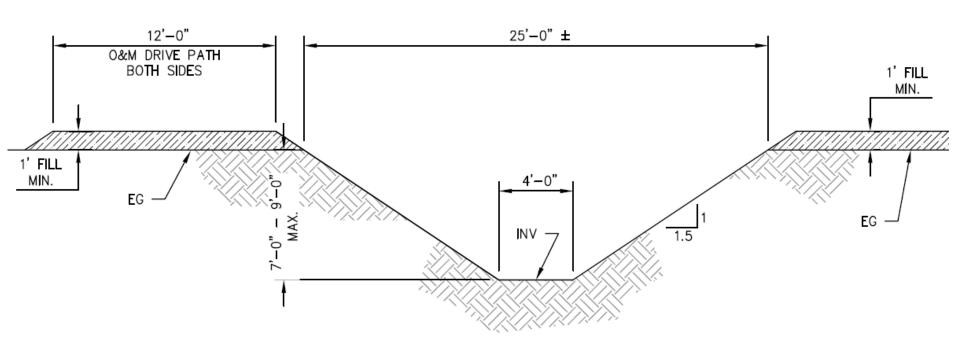


## **Drainage Ditch Preliminary Design**

- Trapezoidal shaped ditch with 4-foot bottom width and 1.5:1 side slopes
- Invert depths of at least one foot below the seepage threshold
- Ditch sized for same flows as the interceptor line
- Discharges to local canals or ESBP/SJR/Sand Slough
- DWR Urban Levee Design Criteria followed for set-backs from the toe of the levees
  - 20-foot drive path, 50-foot set back from edge of field
  - Ditch invert above an additional 10:1 sloped surface past the 70 feet



## **Drainage Ditch – Typical Detail**





## Interceptor Line Preliminary Design

- USBR Drainage Manual methodology followed
- Channel water surface elevation from SJRRP HEC-RAS model
- Pipe invert depths of at least one foot below the seepage threshold (typically of 6 to 9.5 feet)
- HDPE single wall drainage pipe, diameters of 8-, 10-, 12-, and 15-inches
- Minimum pipe slope of I foot per I,000 feet, except in special site conditions
- Well graded engineered sand and gravel filter, minimum
   4-inches thick placed all around the pipe

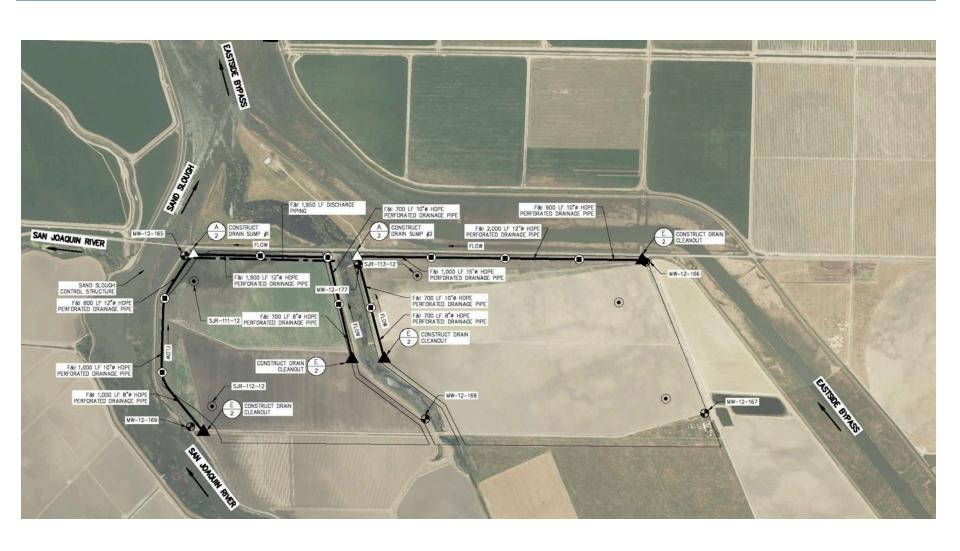


## Interceptor Line Prelim. Design Cont.

- A channel distance flow-path adjustment was made for a river compared to a canal
- Manholes spaced to allow a maximum 1,000 feet pipe run from the manhole for maintenance purposes
- Electric driven submersible pumps
- Dual discharges to local irrigation canals or drains and the SJR/Sand Slough/ESBP facilities
- Installation would be by a "tile drain" trenching machine

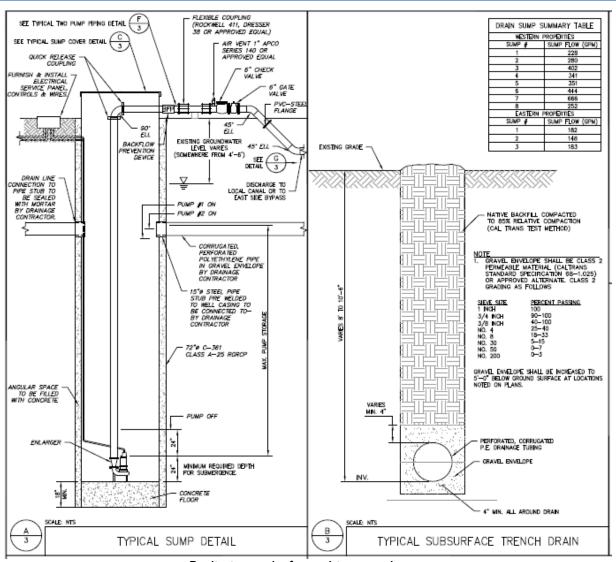


## Interceptor Line – Example Site Plan





## Interceptor Line - Typical Details






## **Interceptor Line – Photos**



Drain Sump, Submersible Pump



Drain Installation





#### **Cost Estimates**

- Discussed methods with local contractors that do the type of work being estimated
  - Inquip Associates: slurry walls
  - Viking Drillers: shallow pumping
  - McElvaney/LIDCO Imperial Valley: interceptor lines
  - M.A. McClish: sheet piles
- Approach similar to methods used by contractors to review, evaluate, and bid work
- Estimated materials and hours for equipment/labor



#### **Cost Estimates**

- Rates developed from Granite Construction labor rate sheet (union wages) and equipment rate sheet, or Caltrans standard rates – all with 15% markup
- Local area material suppliers plug sales tax and 15% markup
  - Granite Materials & Local Ready Mix Suppliers: aggregates related materials & ready mix concrete
  - Groeniger: PVC/DIP pipe, valves, fittings, etc.
  - Piranha Precast: RCP pipe & precast materials
- 25% contingency



## **Present Worth Cost Development**

- 50 year economic analysis
- Federal Water Resource Planning 2013 discount rate 3.75%
- Operations & maintenance costs included
- 25% contingency cost added to replacements

- No design or mobilization costs included in replacement costs
- Replacement frequency

Project Item	Replacement Frequency
Discharge Piping	20 years
Submersible Pumps	15 years
Wells	25 years
Electrical Motors, Controls, Connections	15 years
Drainage Sump & Manhole Structures	40 years
Interceptor Lines	40 years
Slurry Wall, Sheet Piles, Seepage Plug	50 years +



## **O&M** Cost Assumptions

- Electric cost of \$0.18/
   KWH (average PG&E small agricultural rate)
- Pumps operate 365 days/ yr, seven days/wk, 24 hrs/day
- Hydro-jetting of interceptors every four years

- Clean out ditches every
   5 years and remove one
   foot of sediment
- Weed spraying annually for easement area and drainage ditch



## **Summary of Costs**

Seepage Project Alternative	Unit	Estimated Initial Cost Range (\$/unit)**	Present Worth Cost Range (\$/unit)**
Slurry Walls	foot	\$1,100 - \$1,300	\$1,100 - \$1,300
Sheet Piles	foot	\$2,300 - \$2,600	\$2,300 - \$2,600
Seepage Plug	foot	\$1,900 - \$2,200	\$1,900 - \$2,200
Drainage Ditch	foot	\$190 - \$450	\$390 - \$760
Interceptor Lines	foot	\$180 - \$250	\$390 - \$490
Shallow Groundwater Pumps	foot	\$640 - \$840	\$1,300 - \$1,600
Seepage Easements	acre	Based upon appraisal	Based upon appraisal
Buildup of Low Lying Areas (4-foot)*	acre	\$31,000	\$31,000
Buildup of Low Lying Areas (7-foot)*	acre	\$58,000	\$58,000
Channel Conveyance Improvements	n/a	n/a	n/a

#### Notes:

<sup>\*</sup>Approximately 3,000 cubic yard/acre for 4-foot buildup, and 7,900 cubic yard/acre for 7-foot buildup

<sup>\*\*</sup>Costs from preliminary designs prepared n/a: not addressed in this analysis

Mike Day

## **60% DESIGNS**



## **Hydraulic Conductivity Investigation**

- Performed most tests along edge of property at SJR
- Tested historic channels
- Tests spaced about every 1,000 feet
- In areas of known seepage, tests about 500 feet apart



 Hand augered 4-inch hole to 15-foot or less and logged soils



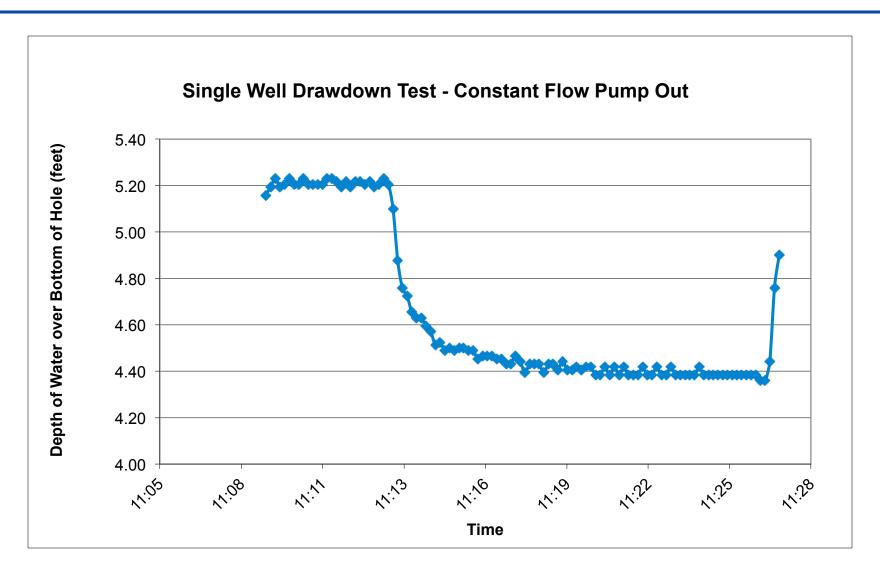
## **Hydraulic Conductivity Investigation**

- Pump in tests performed in dry hole above the water table
- Pump out tests
   performed if water table
   encountered
  - Constant Flow (not able to drain the hole)
  - Hand Auger method
     (pump is able to evacuate the borehole)





## **Hydraulic Conductivity Investigation**





## **60% Design Documents**

- Topographic survey along
   proposed interceptor
   alignment conducted
- Weighted hydraulic conductivity values applied across the site
- Interceptor pipelines, sumps, pumps and discharge lines sized

- Plans for construction prepared – plan view, profiles and details
- Standard specifications
- Quantities and cost estimate

Katrina Harrison

## **REALTY ACTIONS**



## **Purpose and Objective**

- Variety of options available for groundwater seepage mitigation
- Realty Actions include:
  - Seepage License Agreements (Rentals)
  - Seepage Easements (Permanent)
  - Acquisition
- Compensate for higher groundwater levels under the property

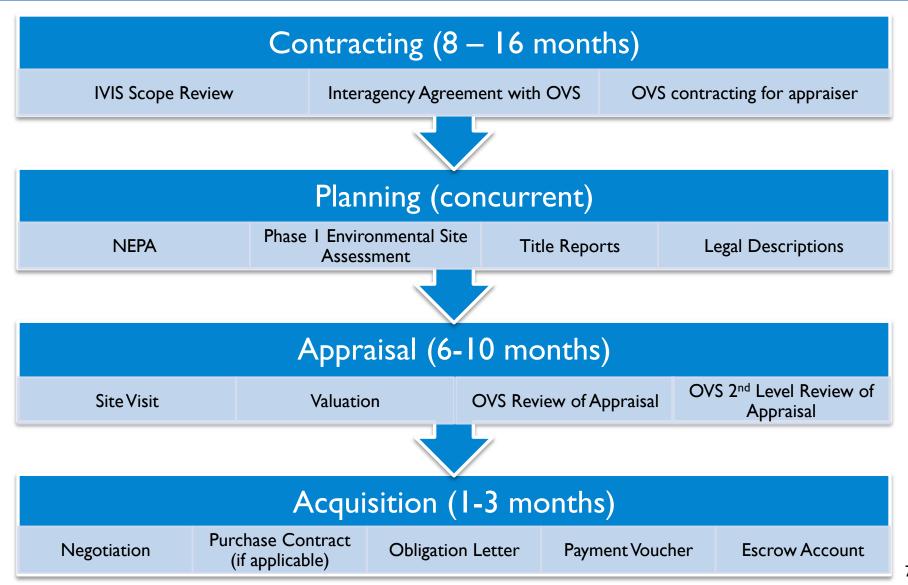


## **Realty Process**

- Goal: Maintain "arms-length" relationship with appraiser
- Solution: Office of Valuation Services (OVS)
- Reclamation contracts with OVS to:
  - Write a scope of work
  - Hire an appraiser
  - Review and revise the appraisal
  - Approve the appraisal for government use



## **Land Acquisition Process**





## **Requests of Landowner**

- Appraiser site visit access
- Answer appraiser questions
- HAZMAT site visit access
- Interview by Reclamation HAZMAT
- Negotiation
- Land ownership, if necessary



#### **Valuation**

- Reclamation must offer the appraised value as a minimum
- Appraisals based on market value, comparison properties for a change in the highest and best use pre and post acquisition
- Reclamation can pay more than the appraised value, with justification
- Landowner may, at their own cost, obtain their own appraisal, which Reclamation will consider



#### **Licenses and Easements**

- License Agreements
  - Temporarily allow higher groundwater levels
  - Rental rates for property
- Seepage Easements
  - Permanently allow higher groundwater levels
  - Encumbrance on deed
  - Recorded with the County



## **Easement Language**

- the permanent right
- regardless of future crop changes or other improvements made by the Grantor
- to raise groundwater levels
- as a result of water released in a manner consistent with the San Joaquin River Restoration Settlement Act, or any amendment of that statute, or to comply with any court order requiring releases from Friant Dam in order to comply with California Fish and Game Code Section 5937 or any other laws intended to protect fish in the San Joaquin River,
- and the right to raise groundwater levels as a result of refuge water supply in the San Joaquin River



## Realty Agreements Summary

- Compensation may provide additional flexibility to the landowner for seepage project construction
- Reclamation will negotiate on terms
- Each parcel is unique and we will consider special circumstances brought to our attention during negotiations

## QUESTIONS



#### **Contact**

- Technical Feedback Group: Katrina Harrison
  - **916-978-5465**
  - KHarrison@usbr.gov
- Seepage Concerns: Seepage Hotline
  - **-916-978-4398**
  - InterimFlows@restoresjr.net

