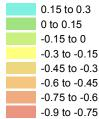


## Subsidence Rates (feet/year) July12 to July15-Free July 2012 to July 2015



## **GPS** Coordinates

- GPS Point-December 2011
- GPS Point-added July 2012
- GPS Point-added December 2013

Ν

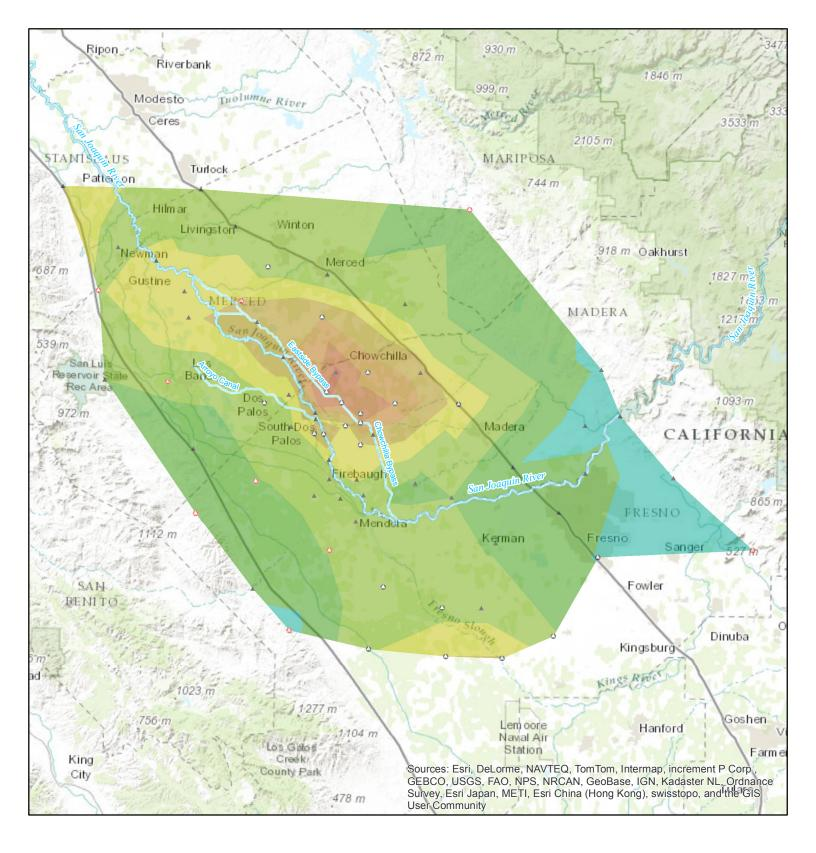




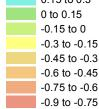
Reclamation Subsidence GPS Stations

Subsidence rates calculated by comparing survey values at GPS Stations for the dates specified in the legend.

Path: S:\214-CVP-Friant Division\San Joaquin River\Subsidence Mapping\\_GIS\SJRRP-Subsidence Mapping-20150731.mxd



## Subsidence Rates (feet/year) July14 to July15-Free July 2014 to July 2015 0.15 to 0.3







Ν

Subsidence rates calculated by comparing survey values at GPS Stations for the dates specified in the legend.

Path: S:\214-CVP-Friant Division\San Joaquin River\Subsidence Mapping\\_GIS\SJRRP-Subsidence Mapping-20150731.mxd