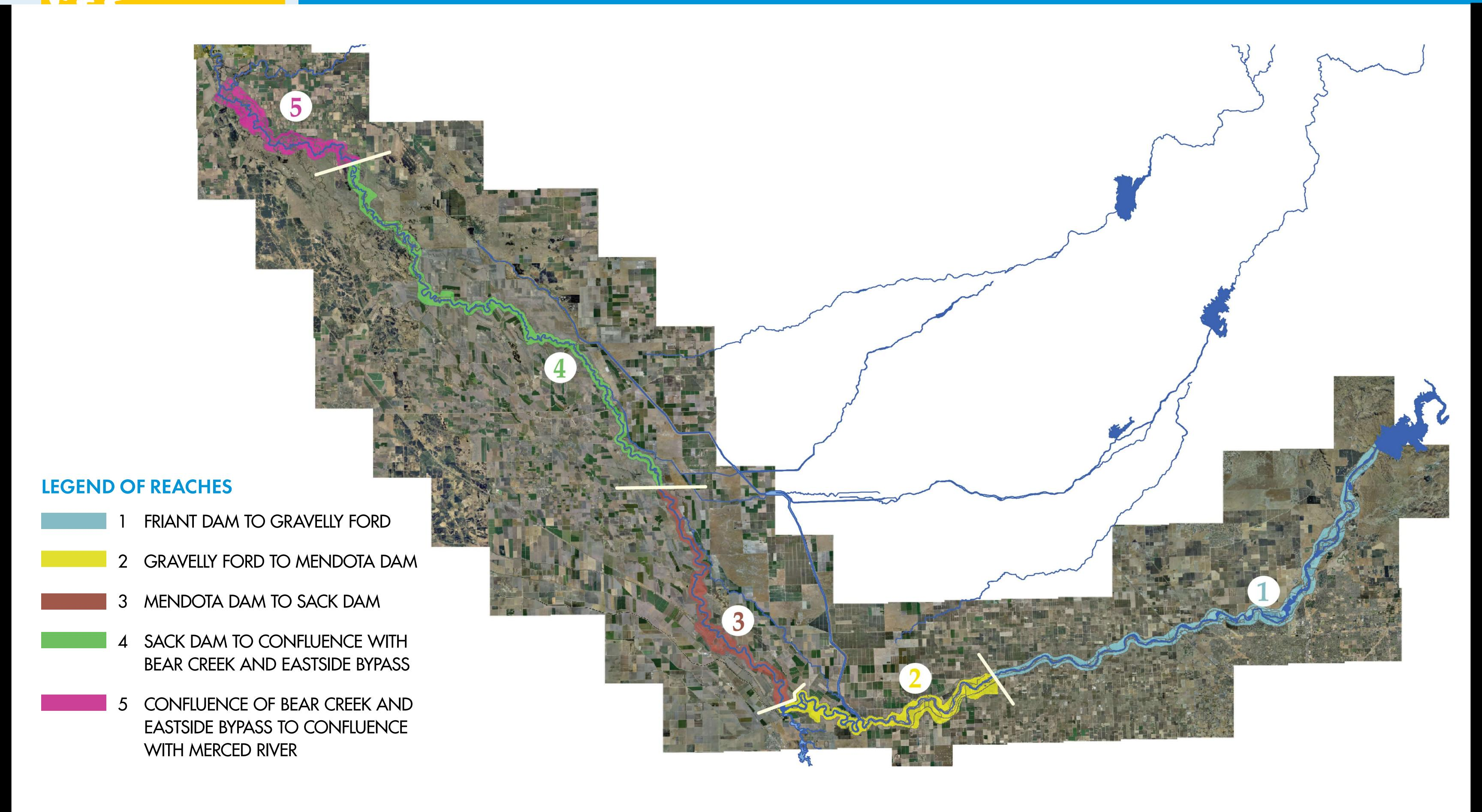
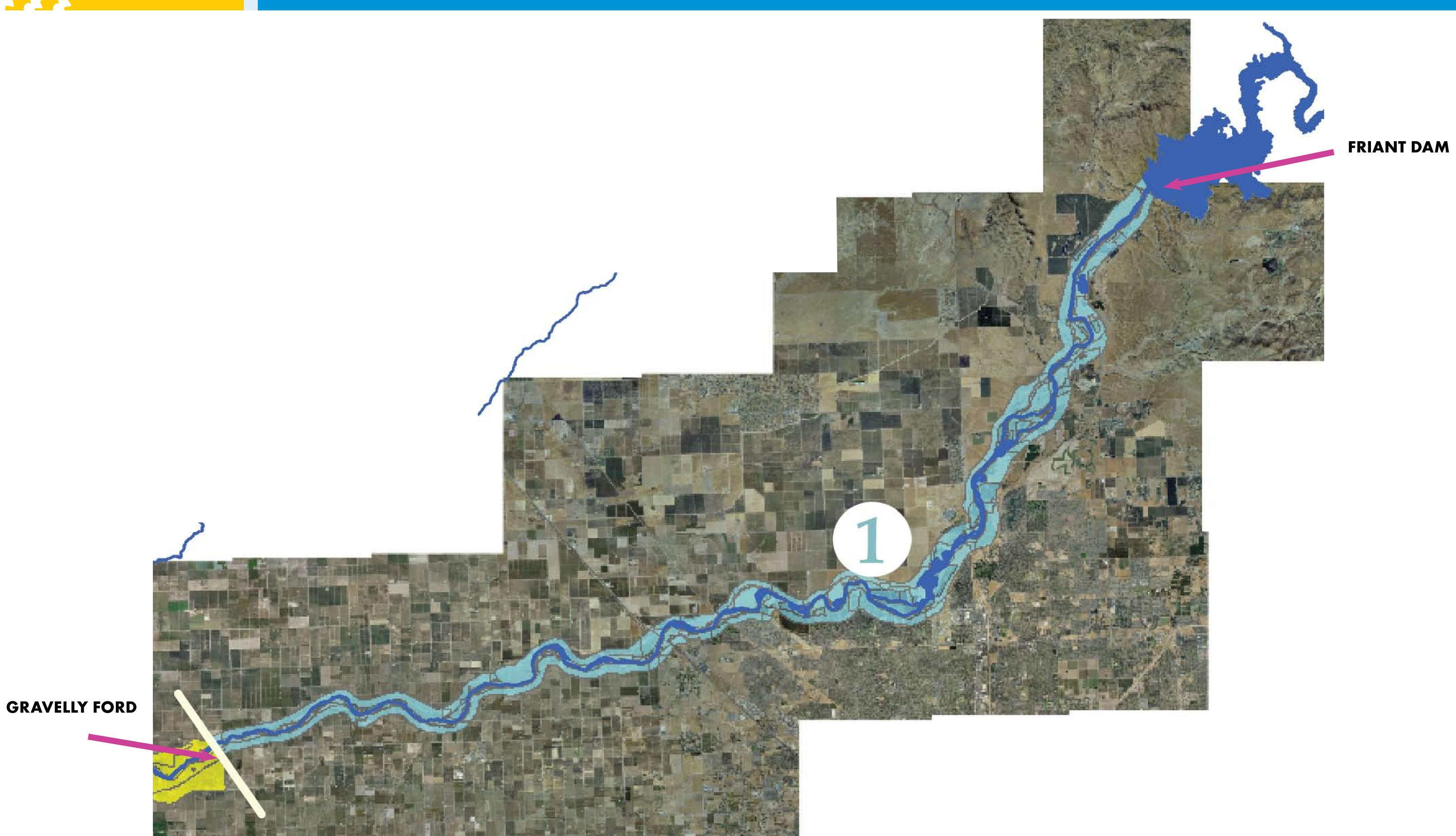


## San Joaquin Program Area





## Reach 1: Friant Dam to Gravelly Ford

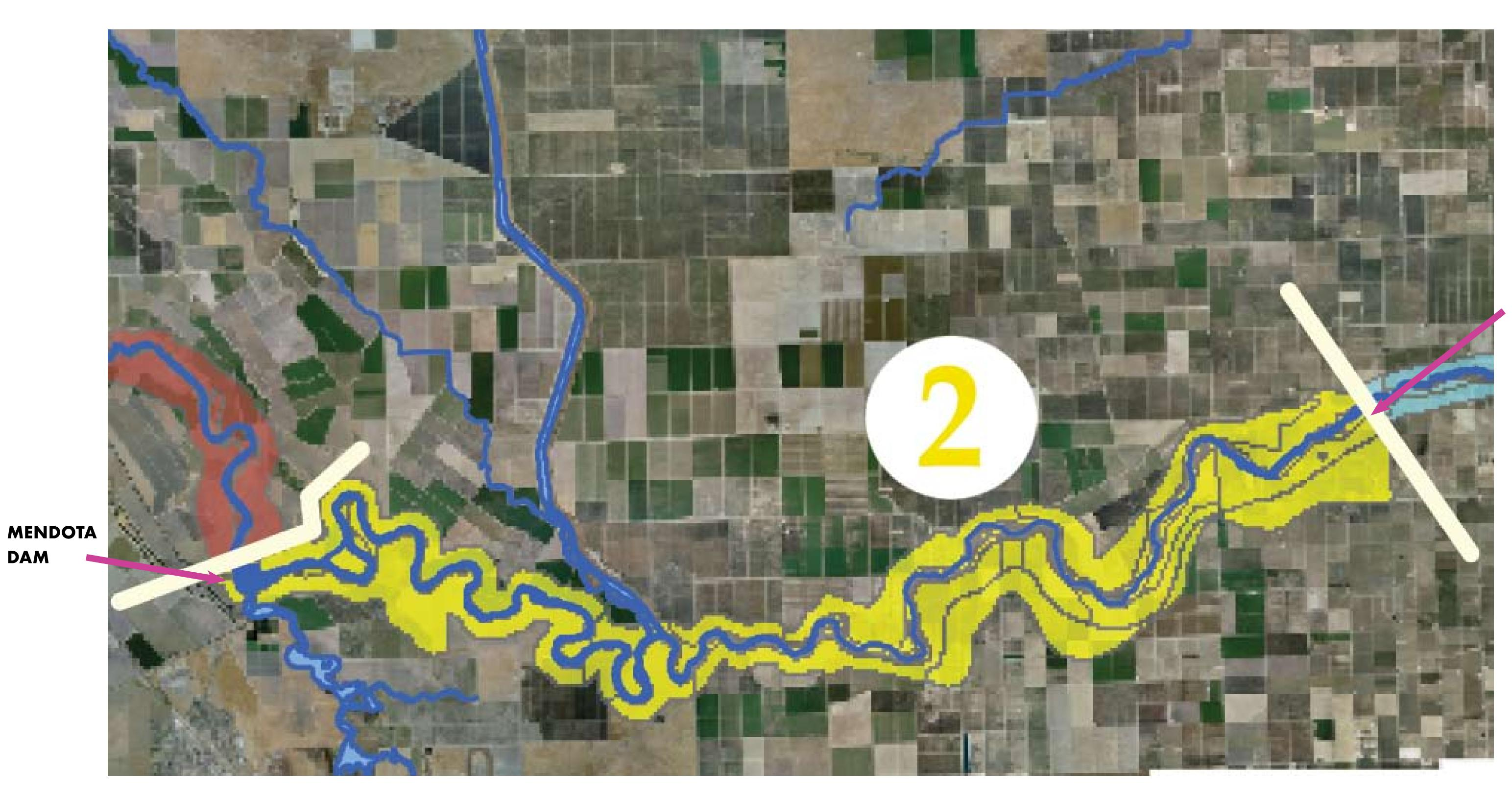




DAM

#### STATION 5

## Reach 2: Gravelly Ford to Mendota Dam

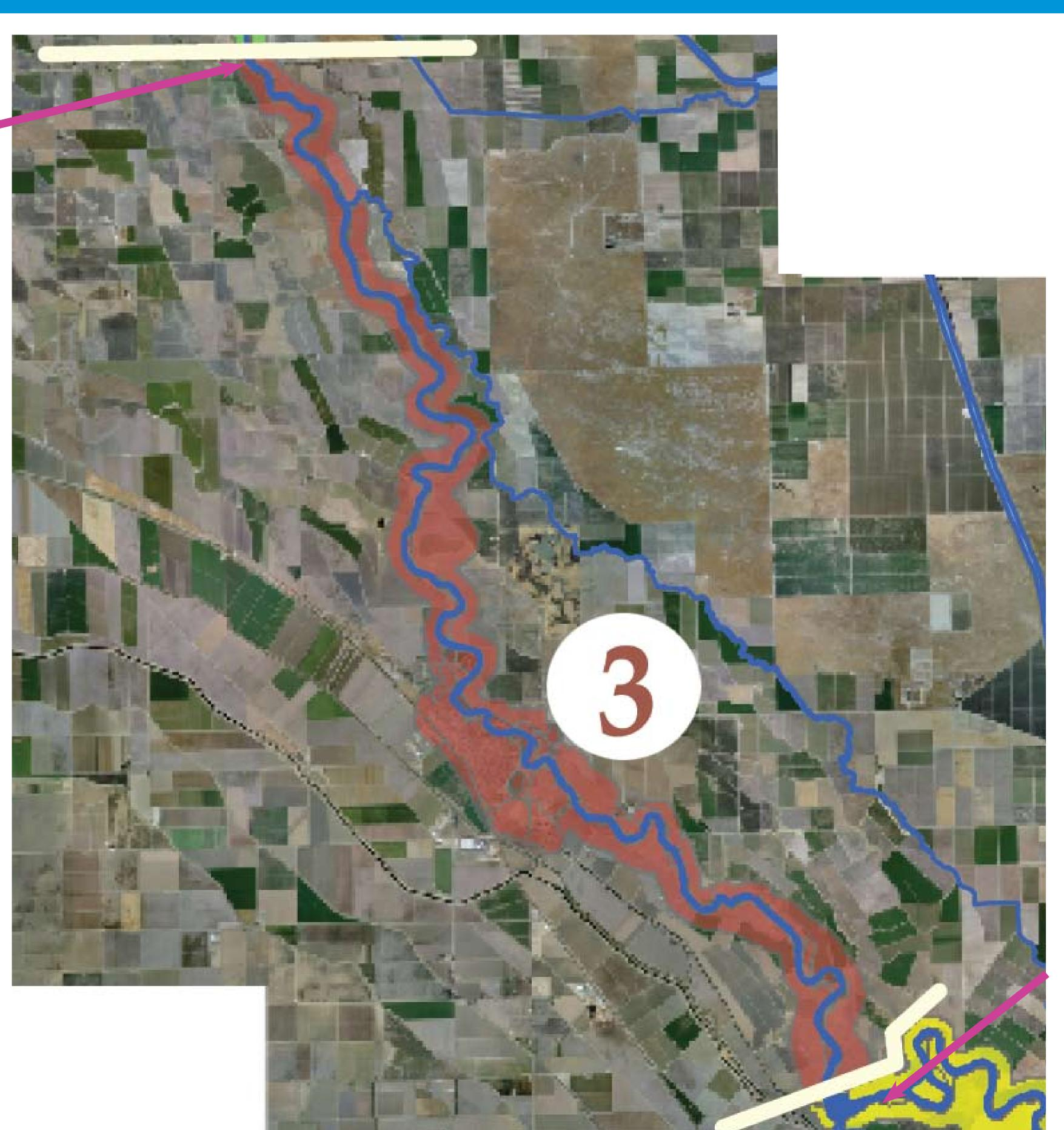


**GRAVELLY FORD** 



## Reach 3: Mendota Dam to Sack Dam

**SACK DAM** 

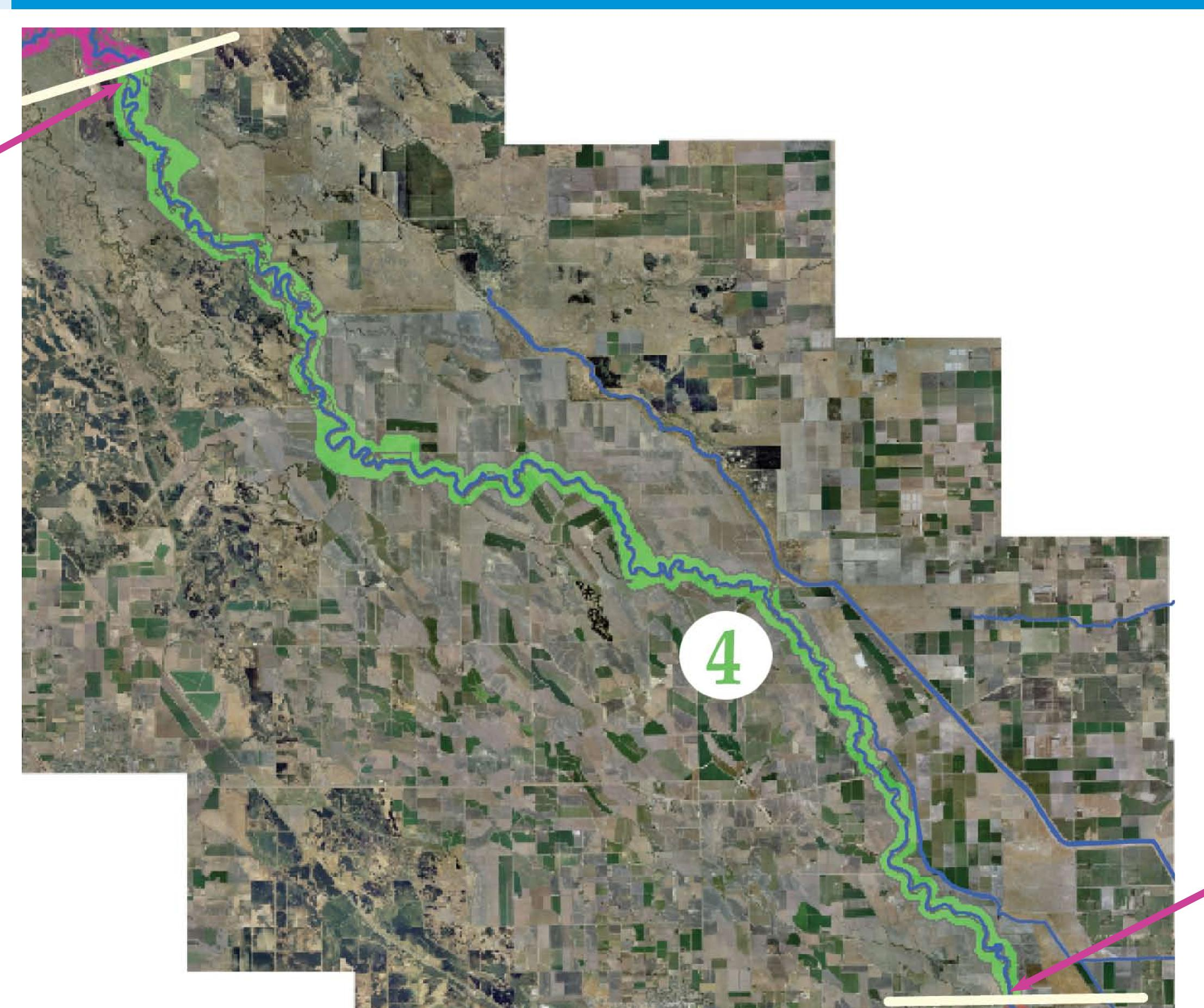


MENDOTA DAM



### Reach 4: Sack Dam to Confluence with Bear Creek and Eastside Bypass

CONFLUENCE WITH BEAR
CREEK AND EASTSIDE BYPASS

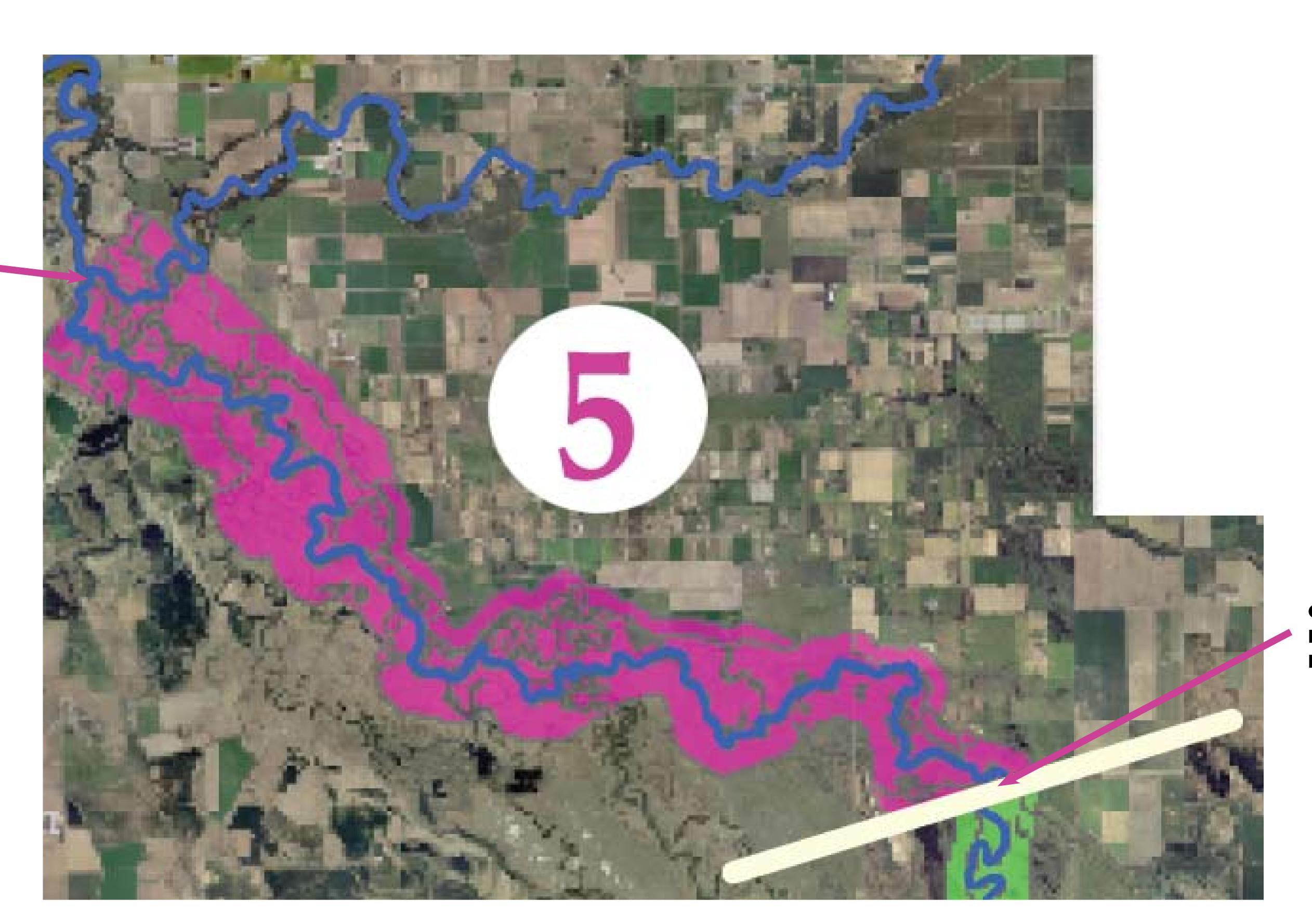


**SACK DAM** 



# Reach 5: Confluence of Bear Creek and Eastside Bypass to Confluence with Merced

CONFLUENCE WITH MERCED



CONFLUENCE OF BEAR CREEK AND EASTSIDE BYPASS